

India Meteorological Department (Ministry of Earth Sciences)

HOURLY UPDATE ON CYCLONIC STORM 'ASANI'

BULLETIN NO. 07

DATE: 11-05-2022 TIME OF ISSUE: 1730 HRS IST


DATE/TIME (IST) OF OBSERVATION	BASED ON 11-05-2022 (1530 HRS IST)
LOCATION LATITUDE/LONGITUDE	THE CYCLONIC STORM 'ASANI' (PRONOUNCED AS 'ASANI') LAY CENTRED AT 1630 HRS IST OF THE 11 th MAY, 2022 OVER WESTCENTRAL BAY OF BENGAL NEAR LATITUDE 16.2°N AND LONGITUDE 81.4°E, ABOUT 30 KM EAST OF MACHILIPATNAM, 40 KM SOUTHWEST OF NARSAPUR.
CURRENT INTENSITY NEAR CENTRE	65-75 KMPH GUSTING TO 85 KMPH
PAST MOVEMENT	MOVED WEST-NORTHWESTWARDS WITH A SPEED OF ABOUT 7KMPH DURING PAST 03 HOURS.
FORECAST MOVEMENT	TO MOVE NORTH-NORTHEASTWARDS AND REACH AROUND NARSAPUR COAST DURING NEXT SIX HOURS. IT WOULD THEN MOVE ALONG YANAM, KAKINADA & TUNI COASTS AND EMERGE INTO WESTCENTRAL BAY OF BENGAL OFF NORTH ANDHRA PRADESH COAST BY TOMORROW.
FORECAST INTENSITY	 CYCLONIC STORM ASANI LIKELY TO WEAKEN INTO A DEEP DEPRESSION BY NIGHT AND INTO A DEPRESSION BY 12TH MAY MORNING. GALE WIND SPEED REACHING 65-75 KMPH GUSTING TO 85 KMPH IS PREVAILING AROUND THE SYSTEM CENTER OVER WESTCENTRAL BAY OF BENGAL. IT WOULD GRADUALLY DECREASE BECOMING 60-70 KMPH GUSTING TO 80 KMPH DURINING NEXT SIX HOURS OVER THE SAME REGION. FURTHER, IT WOULD DECREASE TO 45-55 KMPH GUSTING TO 65 KMPH OVER WESTCENTRAL BAY OF BENGAL ON 12TH MAY MORNING.
FORECAST WIND ALONG THE COAST	 GALE WIND SPEED REACHING 65-75 KMPH GUSTING TO 85 KMPH LIKELY TO PREVAIL ALONG & OFF KRISHNA, EAST & WEST GODAVARI, YANAM OF PUDUCHERRY UT AND VISAKHAPATNAM DISTRICTS AND 50-60 KMPH GUSTING TO 70 KMPH ALONG & OFF ADJOINING DISTRICTS OF COASTAL ANDHRA PRADESH DURING NEXT SIX HOURS. IT WOULD THEN DECREASE GRADUALLY TO 45-55 KMPH GUSTING TO 65 KMPH OVER THE SAME REGION BY 12TH MAY MORNING. SQUALLY WIND SPEED REACHING 40-50 KMPH GUSTING TO 60 KMPH IS LIKELY TO CONTINUE ALONG & OFF ODISHA AND WEST BENGAL COASTS ON 11TH TO 12TH MAY

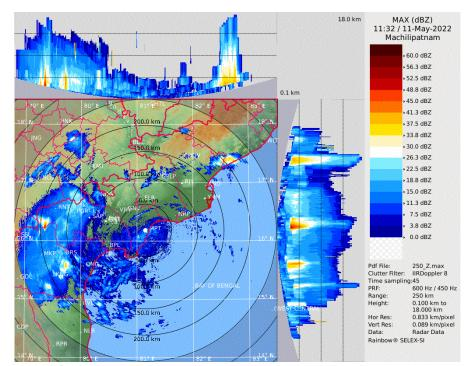
FORECAST RAINFALL	11 th MAY: LIGHT TO MODERATE RAINFALL AT MOST PLACES WITH HEAVY TO VERY HEAVY RAINFALL AT A FEW PLACES IS LIKELY OVER COASTAL ANDHRA PRADESH AND HEAVY RAINFALL AT ISOLATED PLACES IS LIKELY OVER SOUTH COASTAL ODISHA.
	12 th May: Light to moderate rainfall likely at many places over coastal andhra pradesh, coastal areas of odisha and west bengal and heavy rainfall at isolated places over coastal andhra pradesh.
FORECAST STORM	STORM SURGE OF HEIGHT ABOUT 0.5 M ABOVE
SURGE	ASTRONOMICAL TIDE IS LIKELY TO INUNDATE LOW LYING
	AREAS OF KRISHNA, EAST & WEST GODAVARI DISTRICTS OF
	ANDHRA PRADESH AND YANAM OF UT OF PUDUCHERRY

SAT : INSAT-3D IMG IMG_TIR1_TEMP 10.8 um 11-05-2022/(1100 to 1126) GMT 11-05-2022/(1630 to 1656) IST



L1C Mercator





Reflectivity imagery from Doppler weather RADAR Vishakhapatnam based on 1702 hrs IST of 11th May 2022.



FORECAST TRACK AND INTENSITY OF CYCLONIC STORM 'ASANI' ALONGWITH CONE OF UNCERTAINTY OVER WESTCENTRAL BAY OF BENGAL BASED ON 0900 UTC OF 11TH MAY 2022



DATE/TIME IN UTC IST=UTC + 0530

L: LOW PRESSURE AREA

WML: WELL MARKED LOW PRESSURE AREA

D: DEPRESSION (17-27 KT)

DD: DEEP DEPRESSION (28-33 KT) CS: CYCLONIC STORM (34-47 KT)

SCS: SEVERE CYCLONIC STORM (48-63KT)

VSCS: VERY SEVERE CYCLONIC STORM (64-89 KT)

ESCS: EXTREMELY SEVERE CYCLONIC STORM (90-119 KT)

SuCS: SUPER CYCLONIC STORM (≥ 120 KT)

	LESS THAN 34 KT
9	34-47 KT
9	≥ 48 KT
	OBSERVED TRACK
	FORECAST TRACK
	CONE OF UNCERTAINTY

STATIONS	DISTANCE(KM) AND DIRECTION FROM STATIONS		
	12.05.22/0600		
MACHILIPATNAM	150,ENE		
KAKINADA	50,SE		
VISHAKHAPATNAM	150,SW		
GOPALPUR	390,SW		

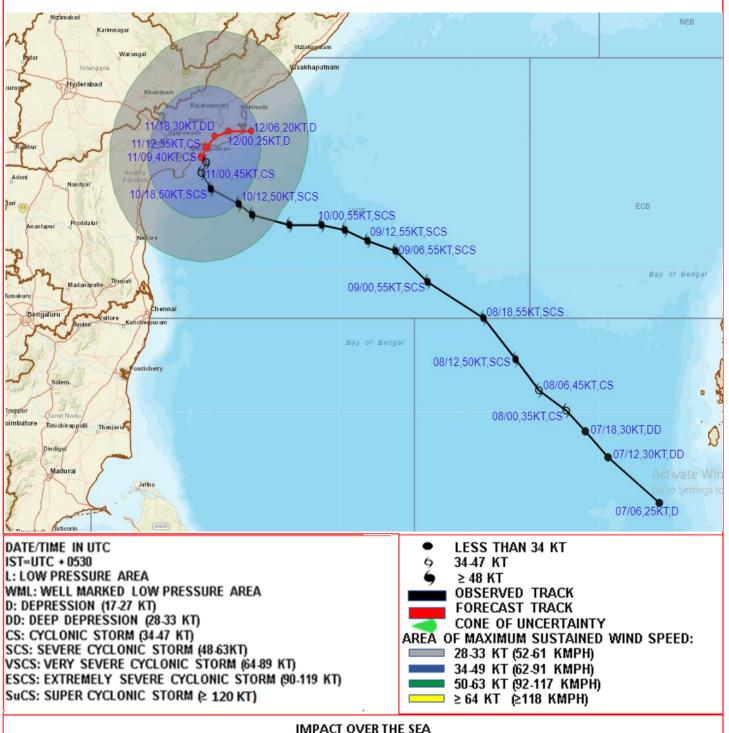
Forecast distance (km) and direction of the centre from nearest 5 coastal stations								
Forecast Date and Time	Lead Period	Lat	Lon	Station 1	Station 2	Station 3	Station 4	Station 5
11.05.22/0900	o	16.1	81.4	MACHILIPATNAM/ FRANCHPET (29,ESE)	NARSAPUR (49,SW)	VIJAYAWADA /GANNAVARAM (80,SE)	NIDADAVOLE (84,SSW)	VIJAYAWADA (96,ESE)
11.05.22/1200	3	16.3	81.5	NARSAPUR (26,SW)	MACHILIPATNAM/ FRANCHPET (39,ENE)	NIDADAVOLE (60,S)	VIJAYAWADA /GANNAVARAM (79,ESE)	VIJAYAWADA (97,ESE)
11.05.22/1800	9	16.5	81.7	NARSAPUR (7,N)	NIDADAVOLE (39,SSE)	MACHILIPATNAM/ FRANCHPET (68,ENE)	KAKINADA (76,SW)	VIJAYAWADA /GANNAVARAM (96,E)
12.05.22/0000	15	16.6	82.0	NARSAPUR (37,ENE)	KAKINADA (46,SSW)	NIDADAVOLE (51,ESE)	MACHILIPATNAM/ FRANCHPET (101,ENE)	TUNI (102,SW)
12.05.22/0600	21	16.6	82.5	KAKINADA (48,SE)	TUNI (84,S)	NARSAPUR (87,ENE)	NIDADAVOLE (101,ESE)	VISHAKHAPATNAM (151,SW)

N : NORTH NNE : NORTH-NORTHEAST NE : NORTHEAST ENE : EAST-NORTHEAST E : EAST ESE : EAST-SOUTHEAST SE : SOUTHEAST SSE : SOUTH-SOUTHEAST S : SOUTH SSW : SOUTH-SOUTHWEST SW : SOUTHWEST WSW : WEST-SOUTHWEST W : WEST

WNW: WEST-NORTHWEST NW: NORTHWEST NNW: NORTH-NORTHWEST



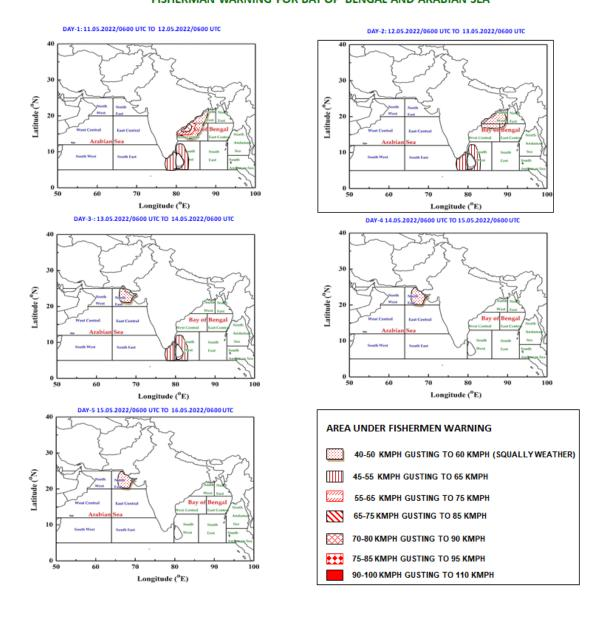
FORECAST TRACK AND INTENSITY ALONGWITH QUADRANT WIND DISTRIBUTION CYCLONIC STORM 'ASANI' OVER WESTCENTRAL BAY OF BENGAL BASED ON 0900 UTC OF ${\bf 11}^{\rm TH}$ MAY 2022



IMPACT OVER THE SEA			
MSW (knot/kmph)	Impact	Action	
28-33 (52-61)	Very rough seas	Total suspension of fishing operations	
34-49 (62-91)	High to very high seas	Total suspension of fishing operations	
50-63 (92-117)	Very high seas	Total suspension of fishing operations	
≥ 64 (≥118)	Phenomenal	Total suspension of fishing operations	

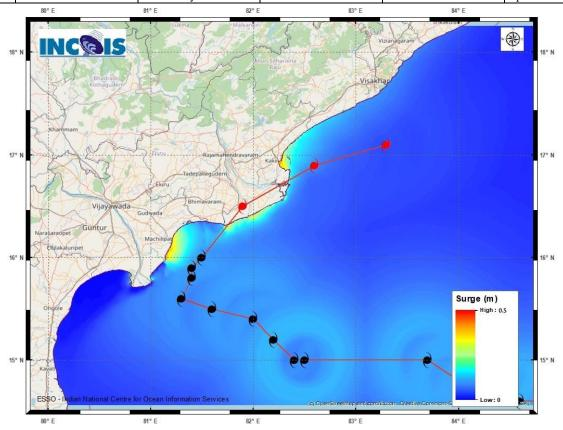
FISHERMEN WARNING GRAPHICS

INDIA METEOROLOGICAL DEPARTMENT FISHERMAN WARNING FOR BAY OF BENGAL AND ARABIAN SEA



STORM SURGE HEIGHT INFORMATION:

MANDAL/TALUK	DISTRICT	STATE / UNION TERRITORY	NEAREST PLACE OF HABITATION		EXPECTED INUNDATION EXTENT (km)
Kakinada	East Godavari	Andhra Pradesh	P. Mallavaram	0.2-0.5	Upto 0.11
Machilipatnam	Krishna	Andhra Pradesh	Pedapatnam	0.2-0.5	Upto 0.14
Razole	East Godavari	Andhra Pradesh	Bendamurulanka	0.3-0.4	Upto 0.19
Mummidivaram	East Godavari	Andhra Pradesh	Katrenikona	0.2-0.3	Nil
Yanam	Yanam	Puducherry	Yanam	0.2-0.3	Upto 0.11



Storm surge graphics from INCOIS for the current system (03B/2022)

Expected Maximum Storm Surge *	0.5 m near Kakinada, East Godavari, Andhra Pradesh and 0.5 m near
	Machilipatnam, Krishna District, Andhra Pradesh